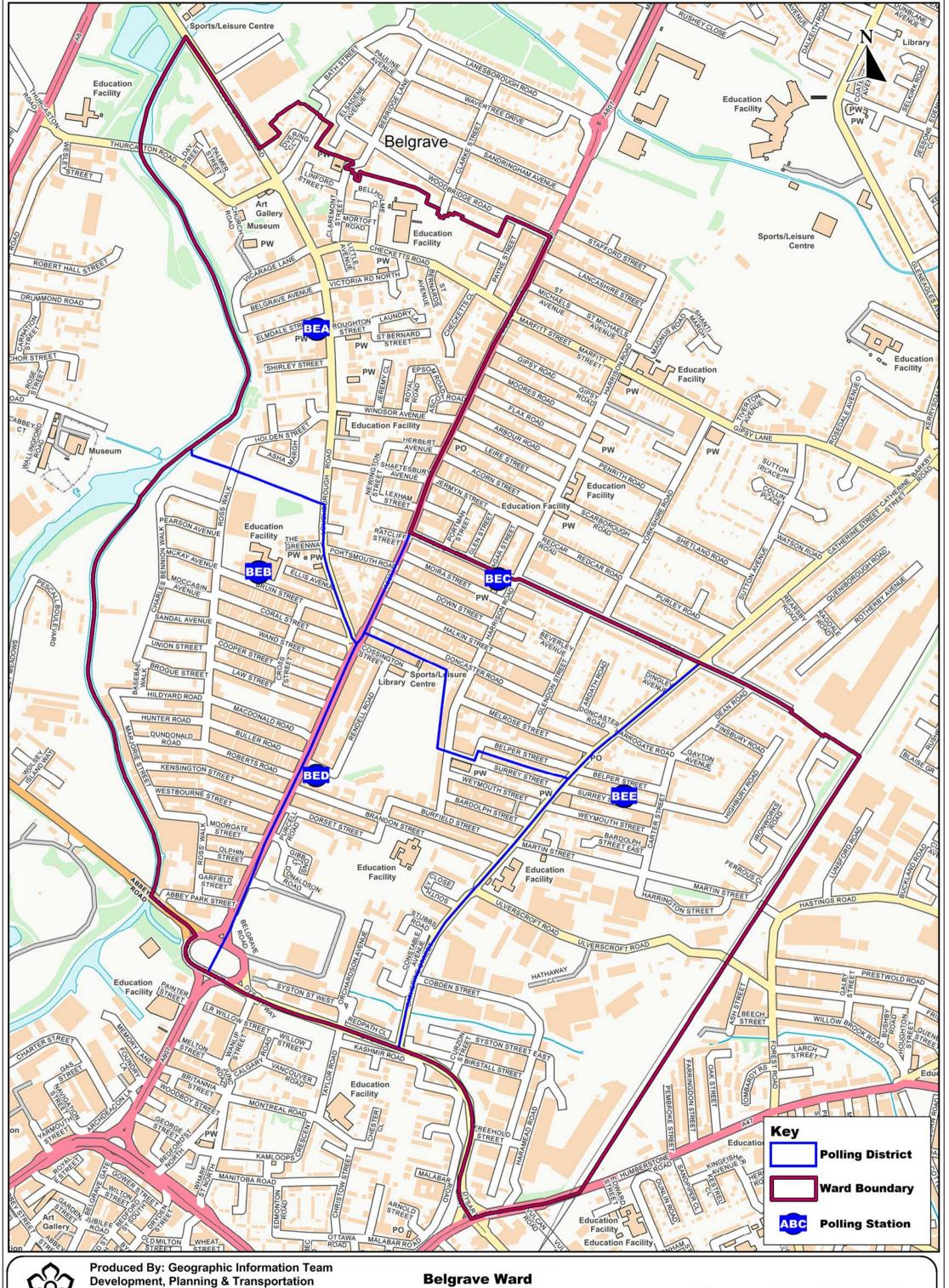




Produced By: Geographic Information Team Development, Planning & Transportation Halford Wing, 2nd Floor, City Hall 115 Charles Street, Leicester LE1 1FZ. Tel: 0116 4542998 www.leicester.gov.uk/planning

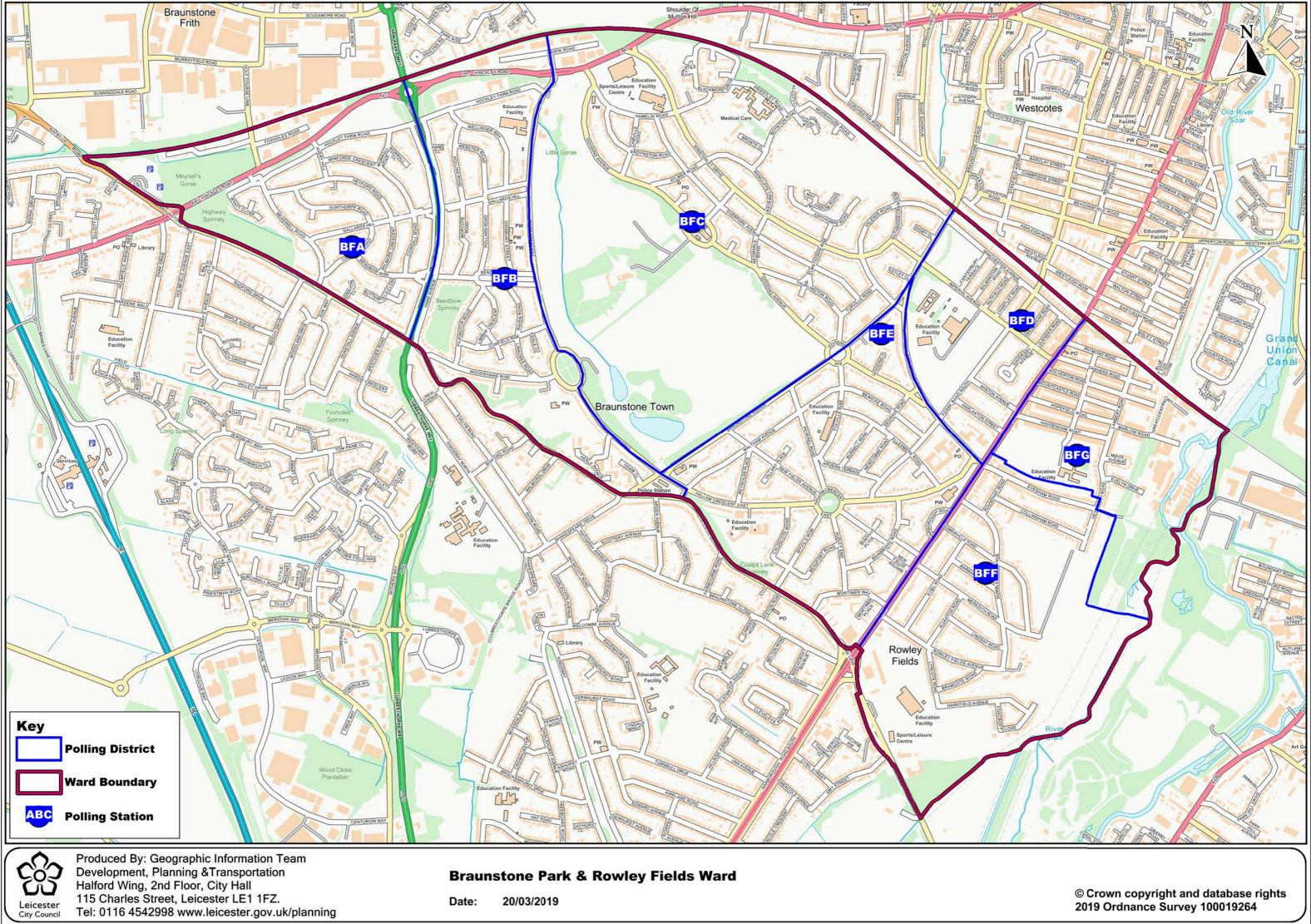
Beaumont Leys Ward

Date: 20/03/2019

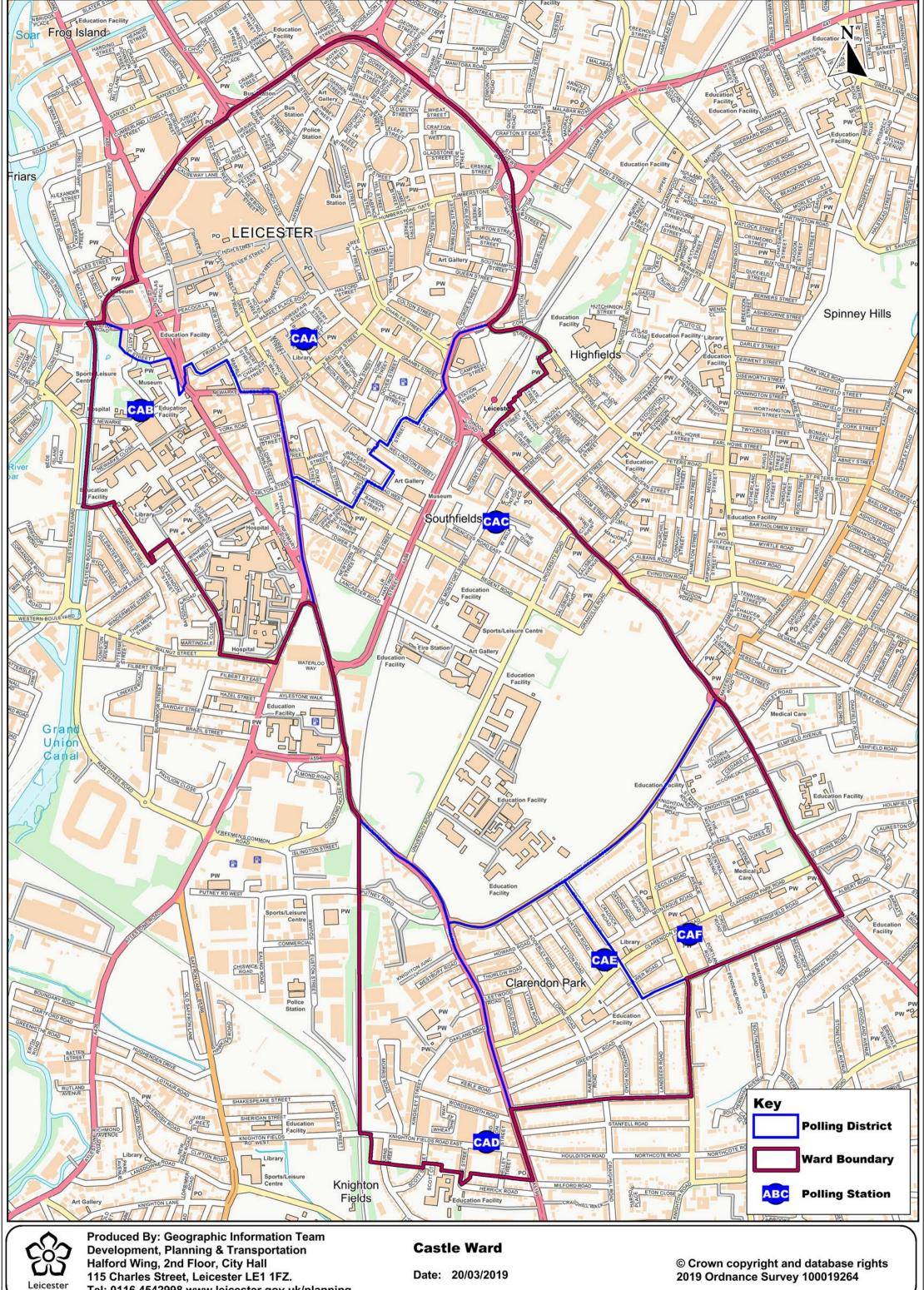


Leicester City Council Produced By: Geographic Information Team Development, Planning & Transportation Halford Wing, 2nd Floor, City Hall 115 Charles Street, Leicester LE1 1FZ. Tel: 0116 4542998 www.leicester.gov.uk/planning

Date: 20/03/2019

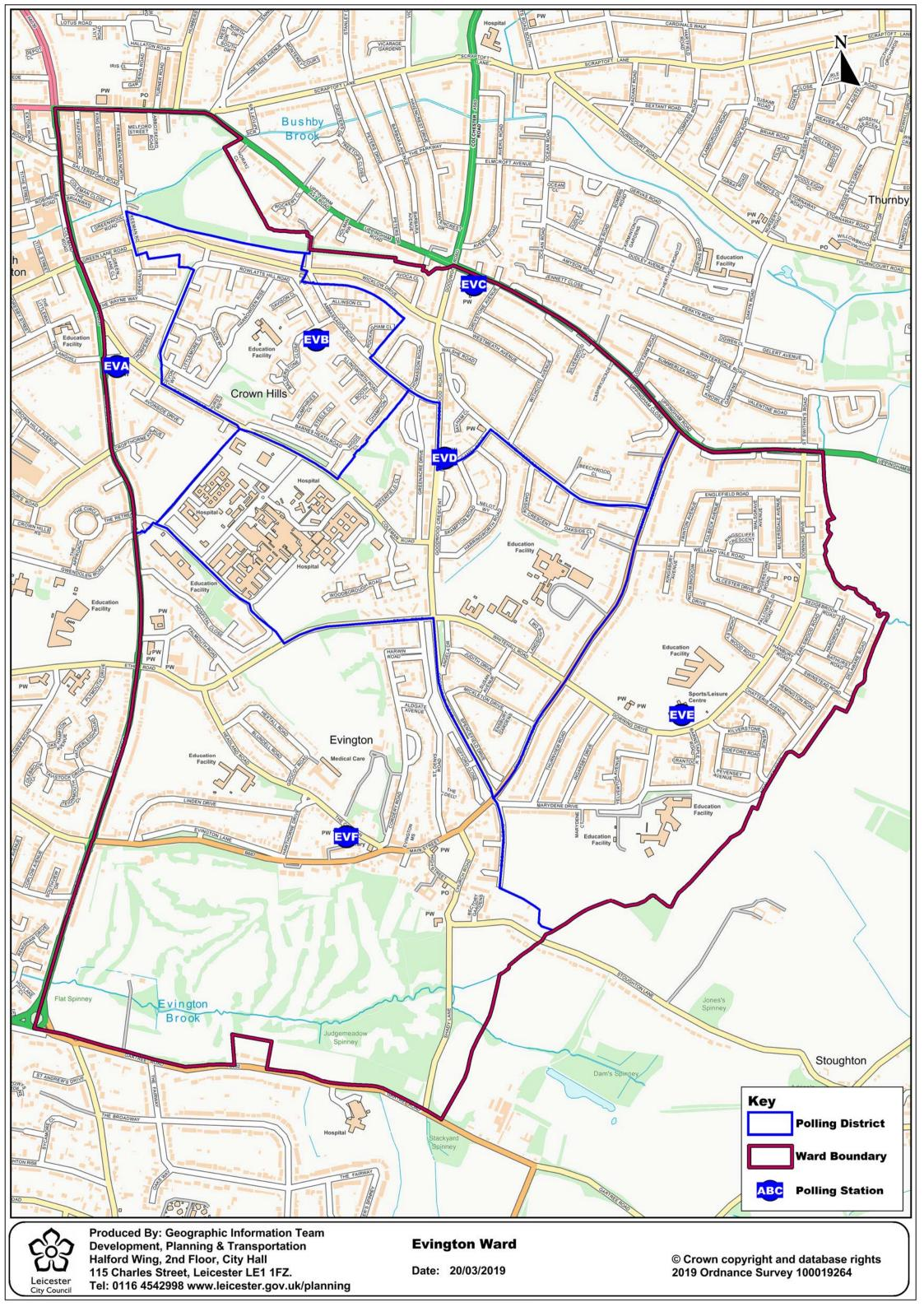


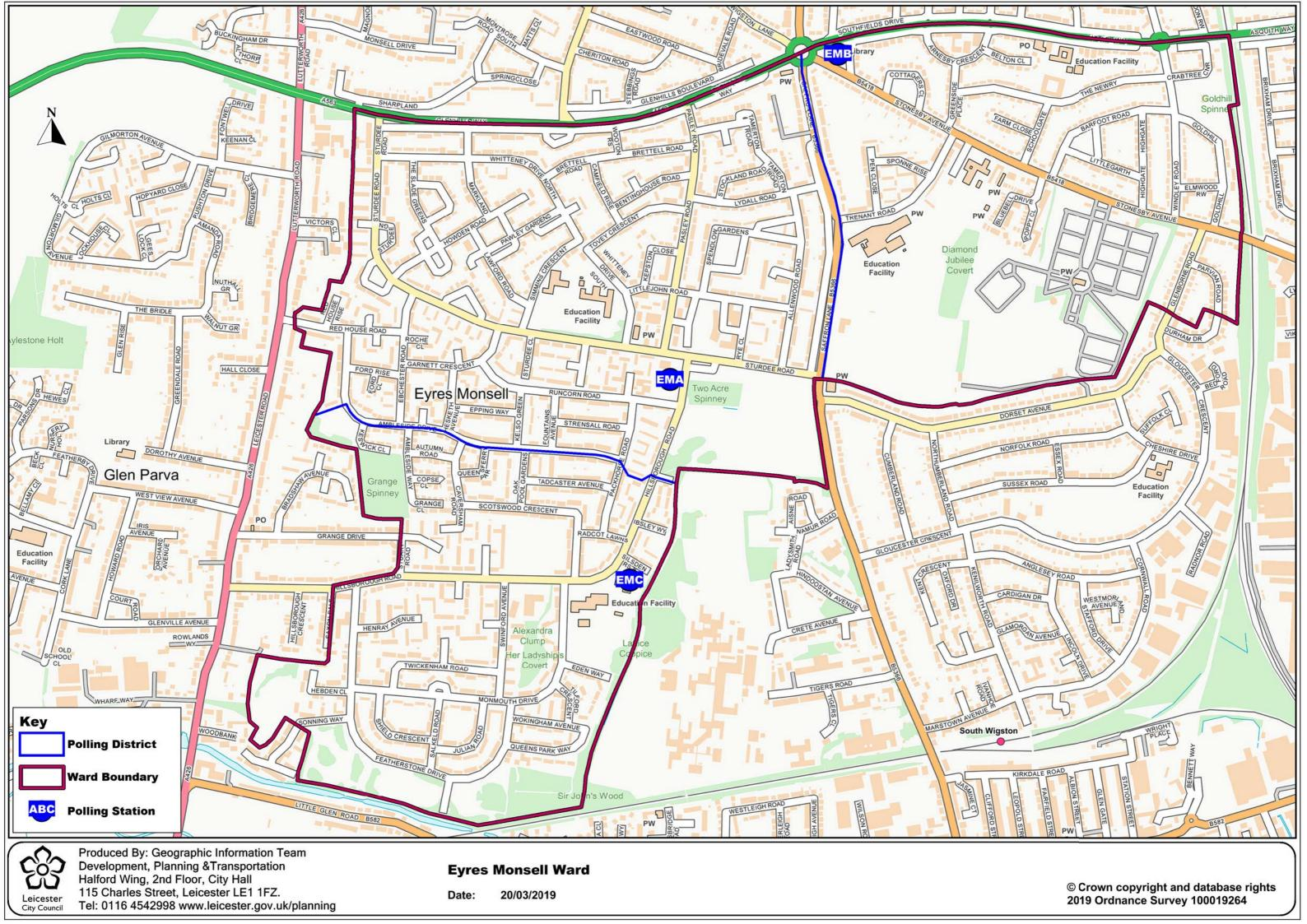
20/03/2019 Date:

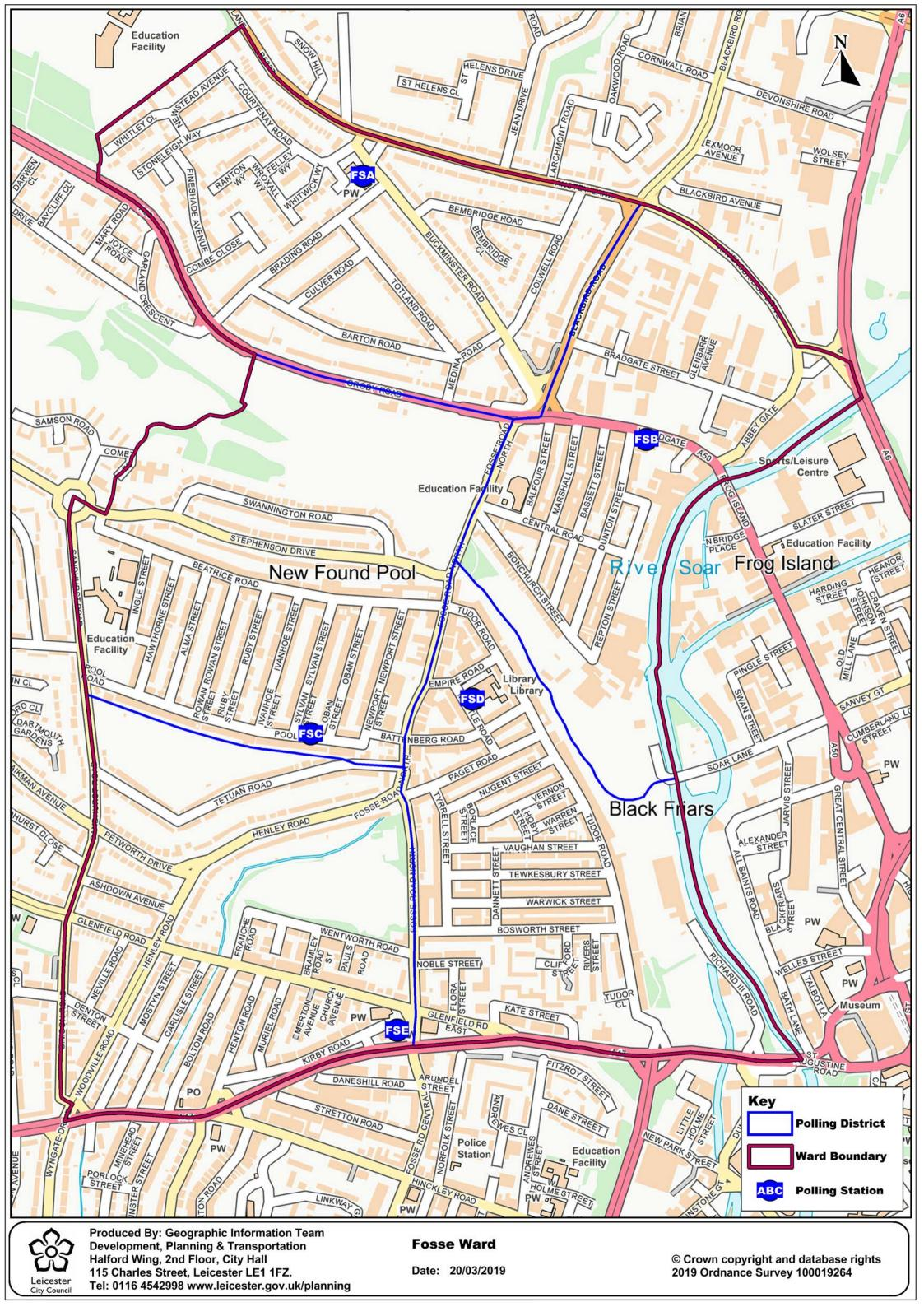


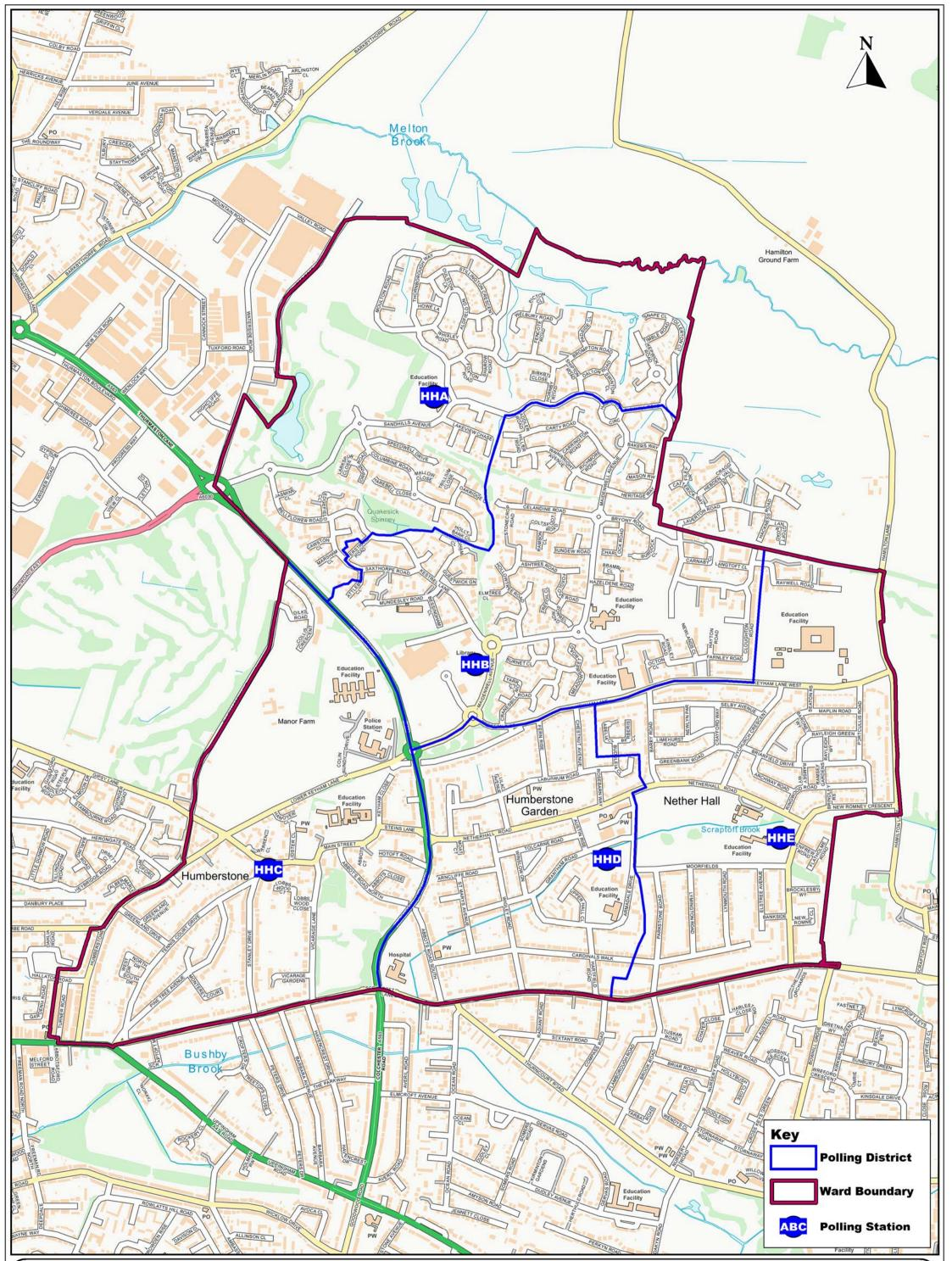
Tel: 0116 4542998 www.leicester.gov.uk/planning

City Council







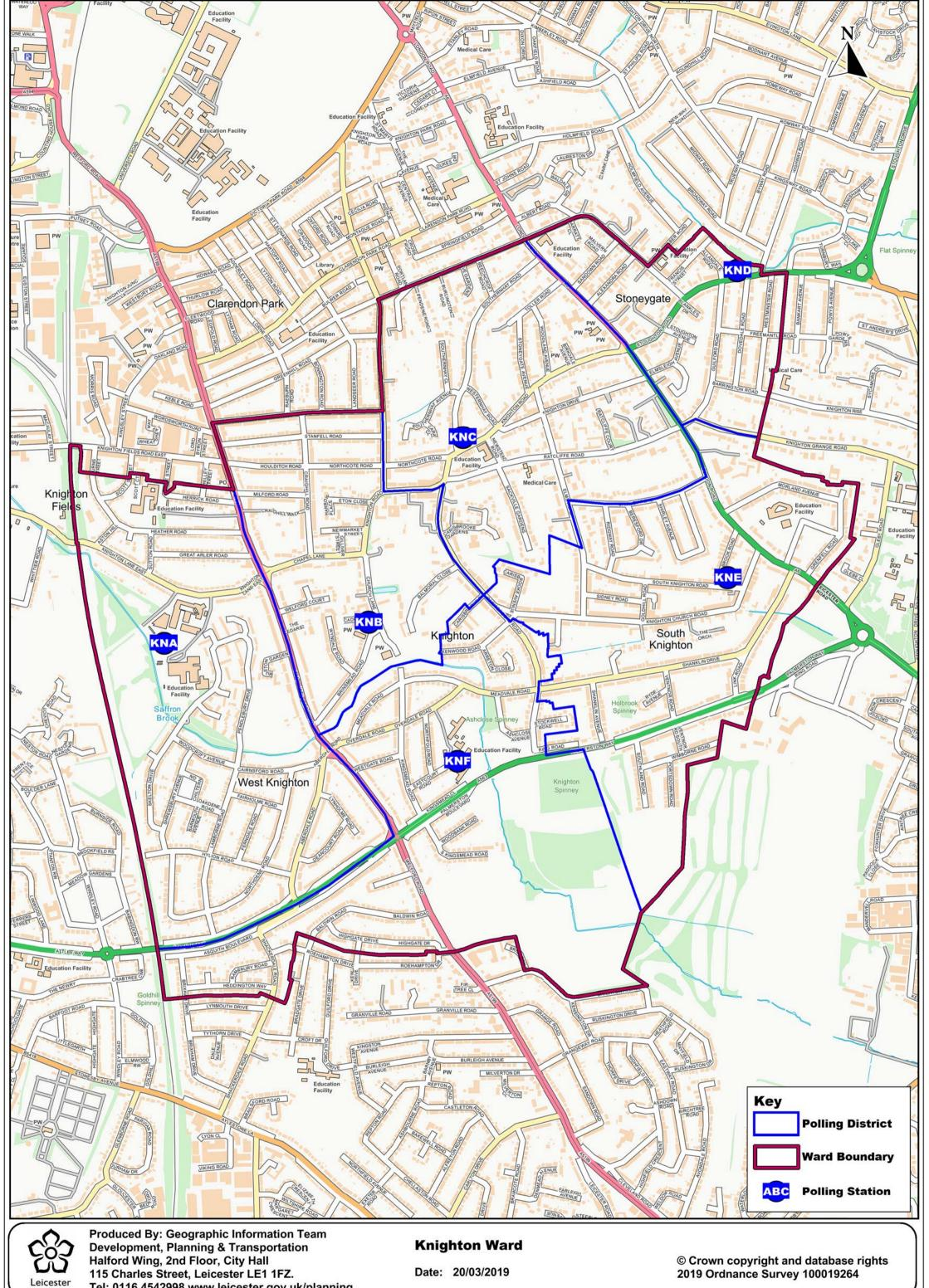




Produced By: Geographic Information Team Development, Planning & Transportation Halford Wing, 2nd Floor, City Hall 115 Charles Street, Leicester LE1 1FZ. Tel: 0116 4542998 www.leicester.gov.uk/planning

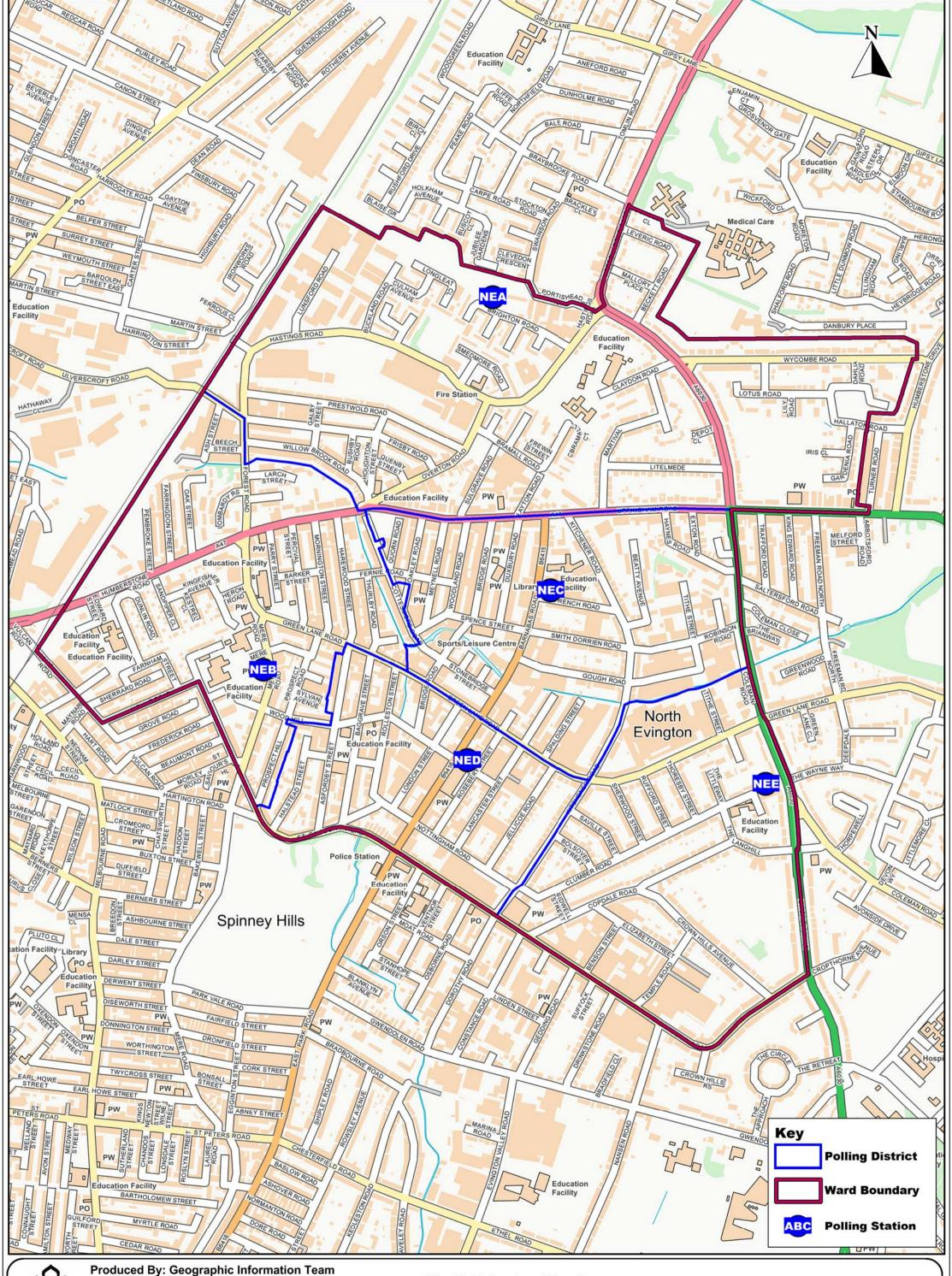
Humberstone & Hamilton Ward

Date: 20/03/2019



Tel: 0116 4542998 www.leicester.gov.uk/planning

City Council



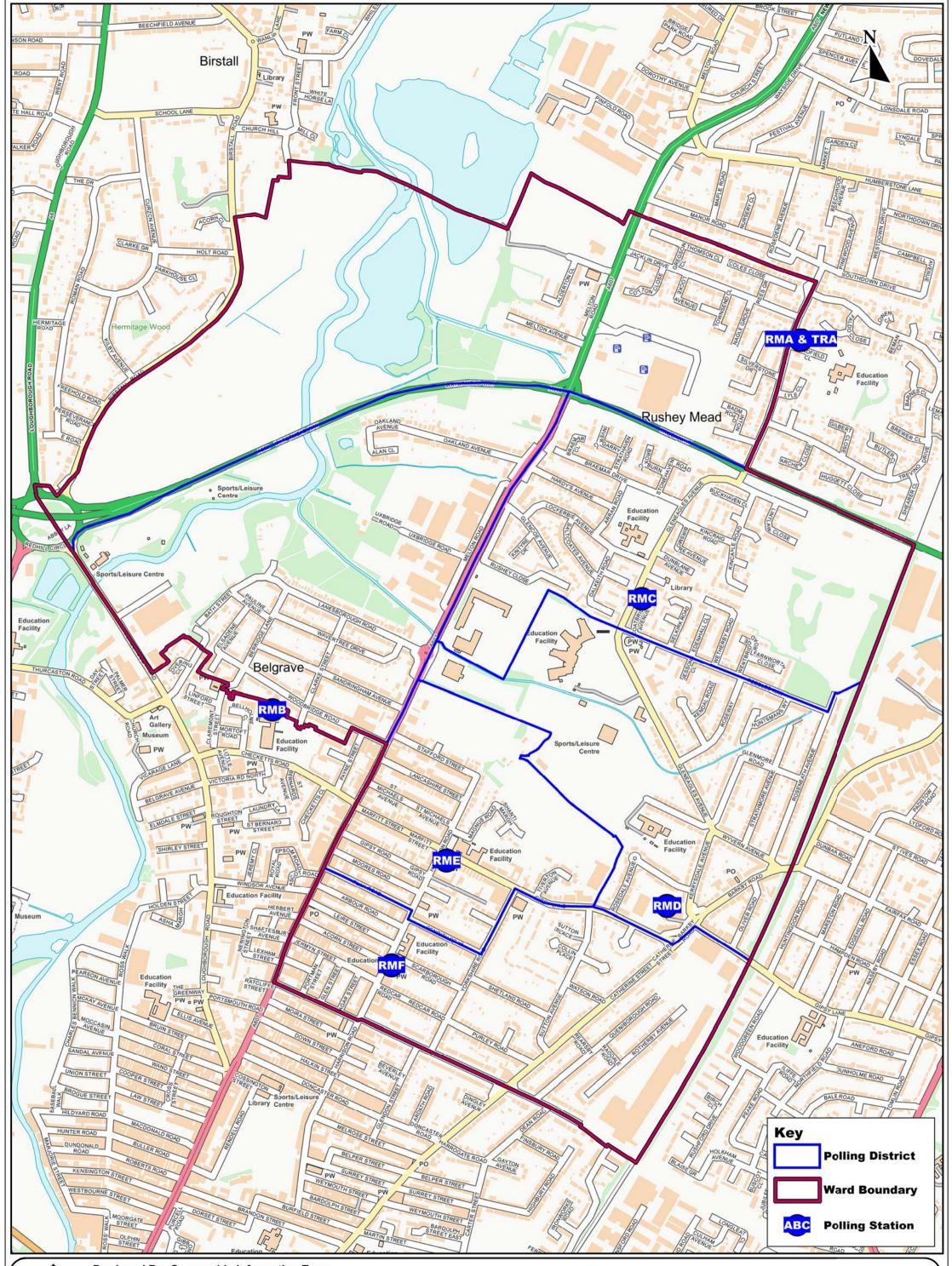
Coord Leicester

City Council

Produced By: Geographic Information Team Development, Planning & Transportation Halford Wing, 2nd Floor, City Hall 115 Charles Street, Leicester LE1 1FZ. Tel: 0116 4542998 www.leicester.gov.uk/planning

North Evington Ward

Date: 20/03/2019

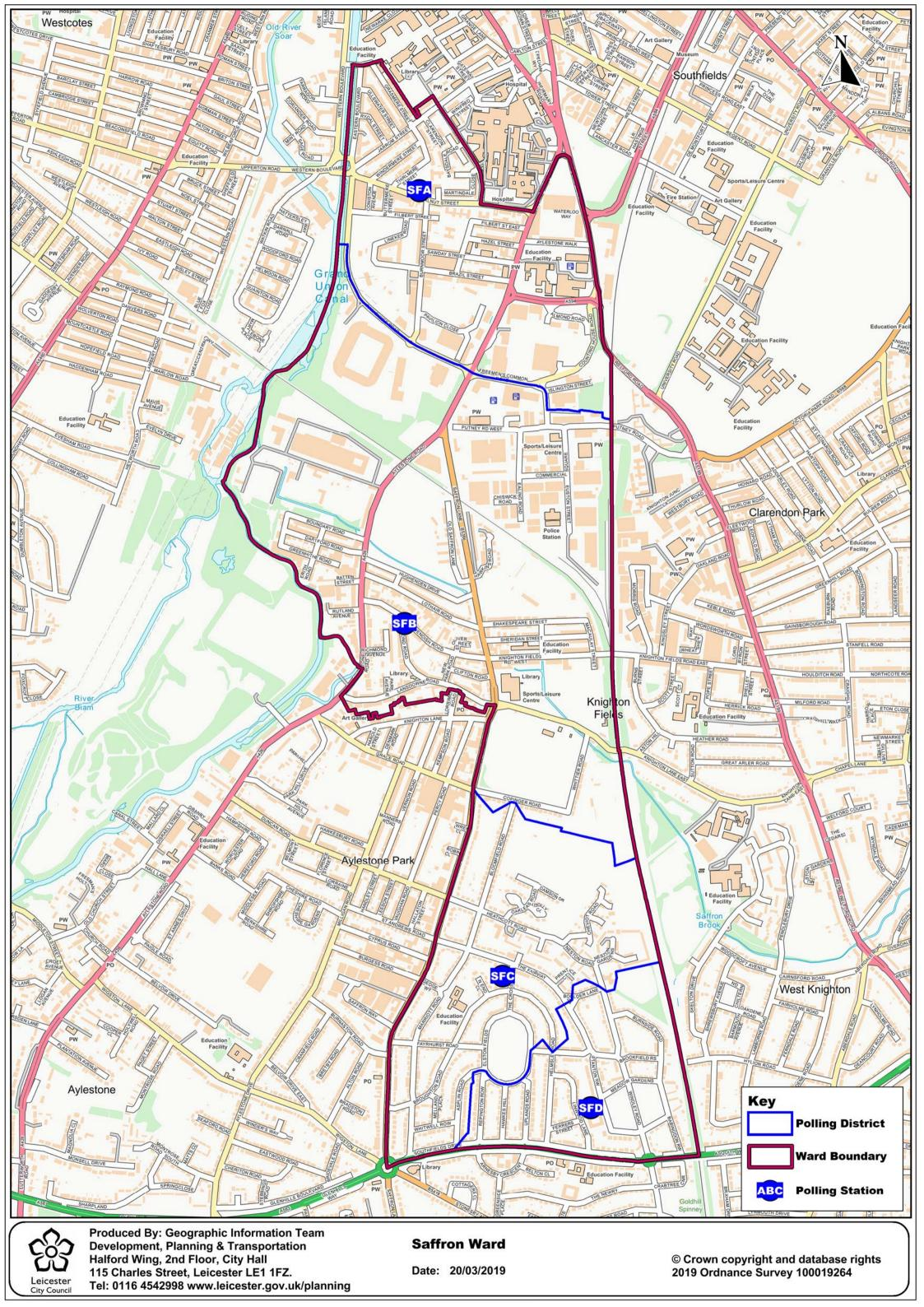


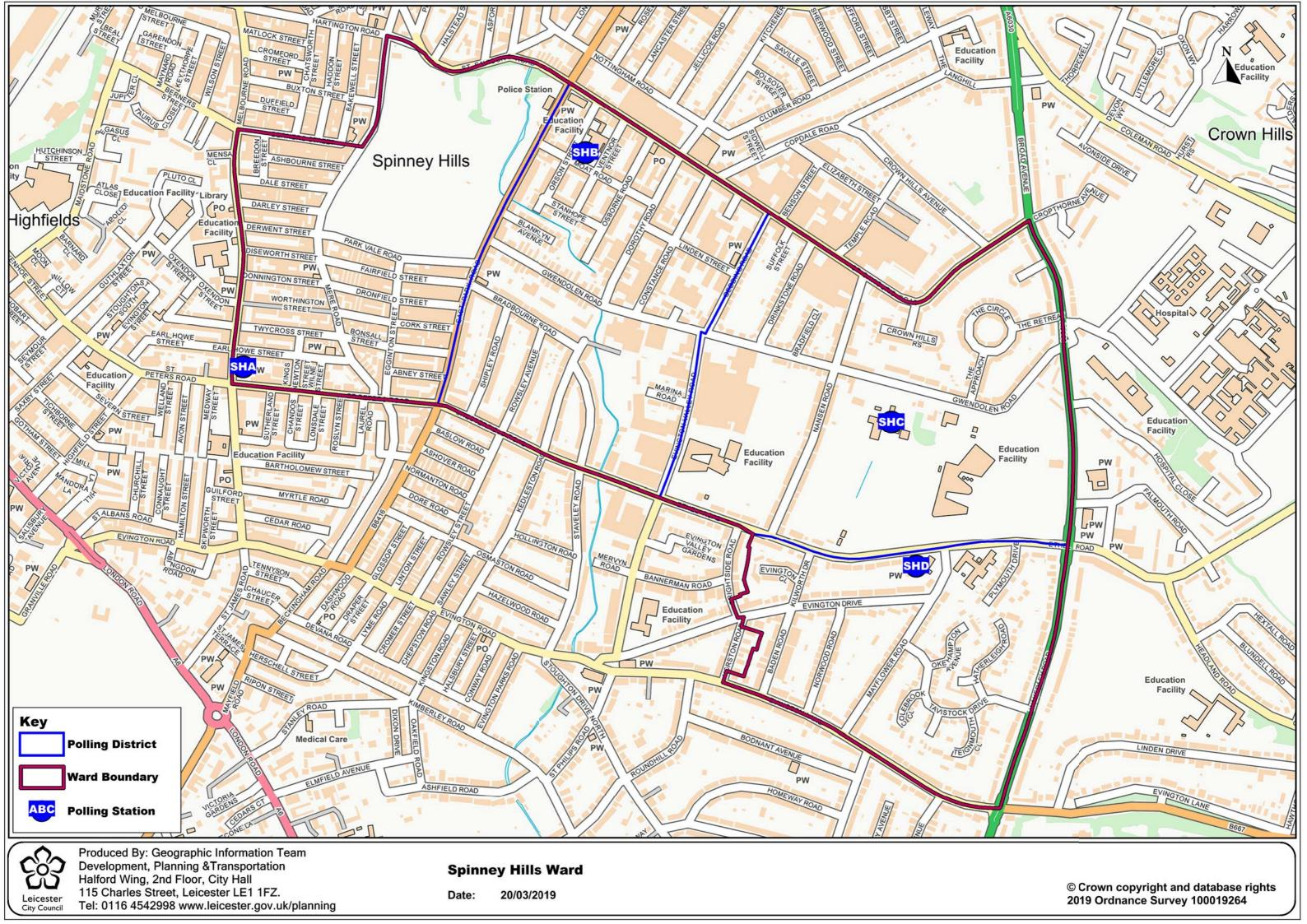


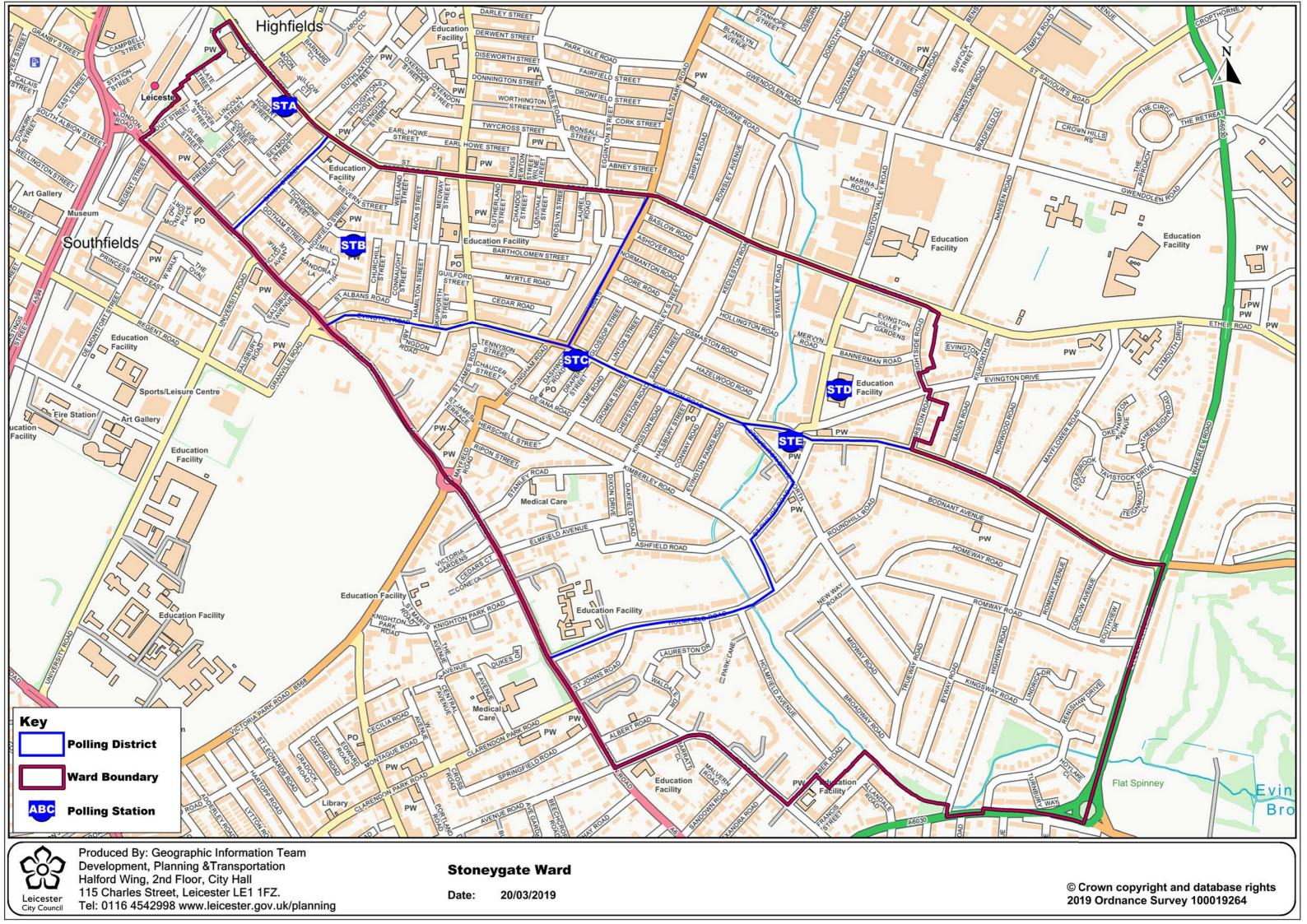
Produced By: Geographic Information Team Development, Planning & Transportation Halford Wing, 2nd Floor, City Hall 115 Charles Street, Leicester LE1 1FZ. Tel: 0116 4542998 www.leicester.gov.uk/planning

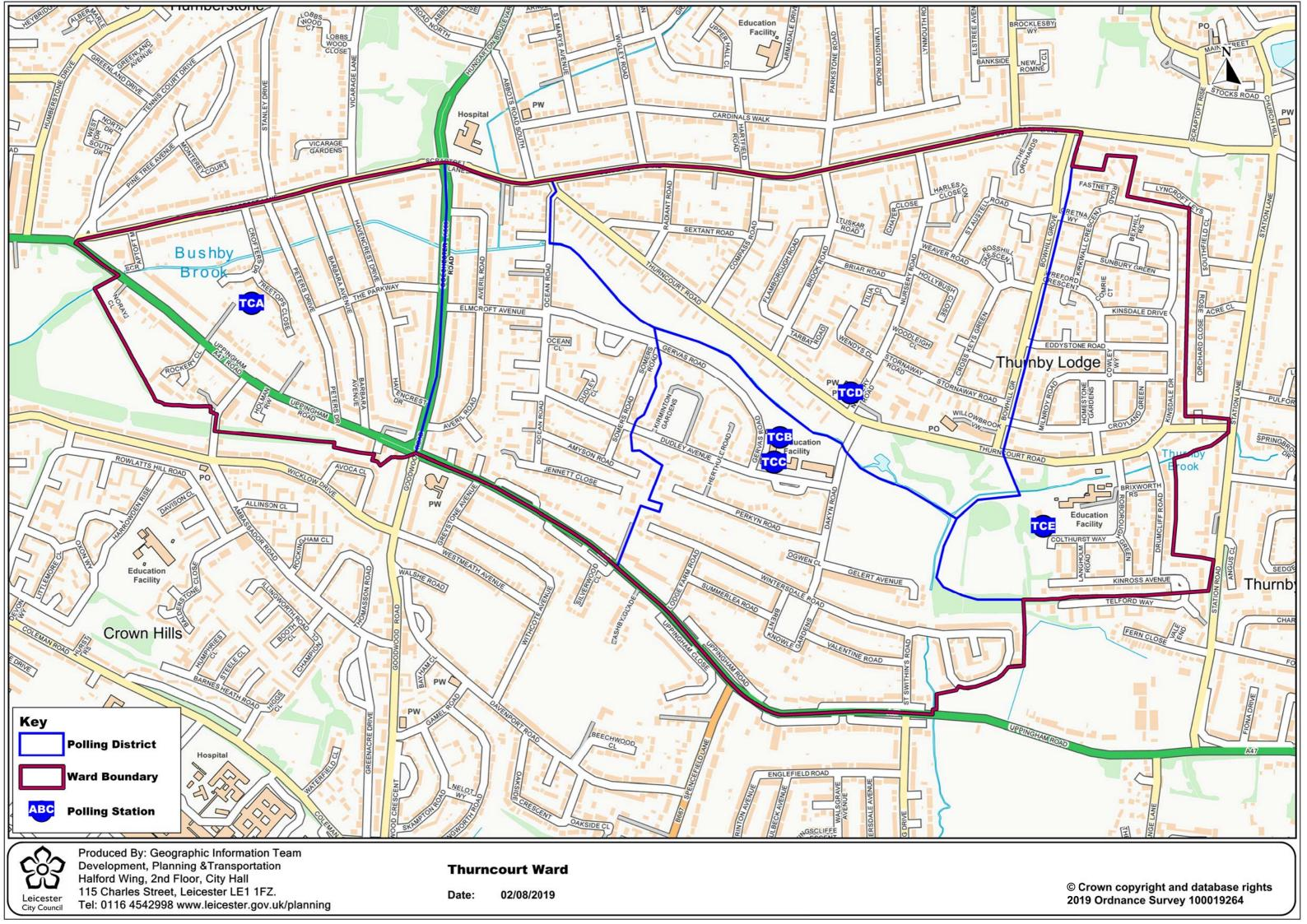
Rushey Mead Ward

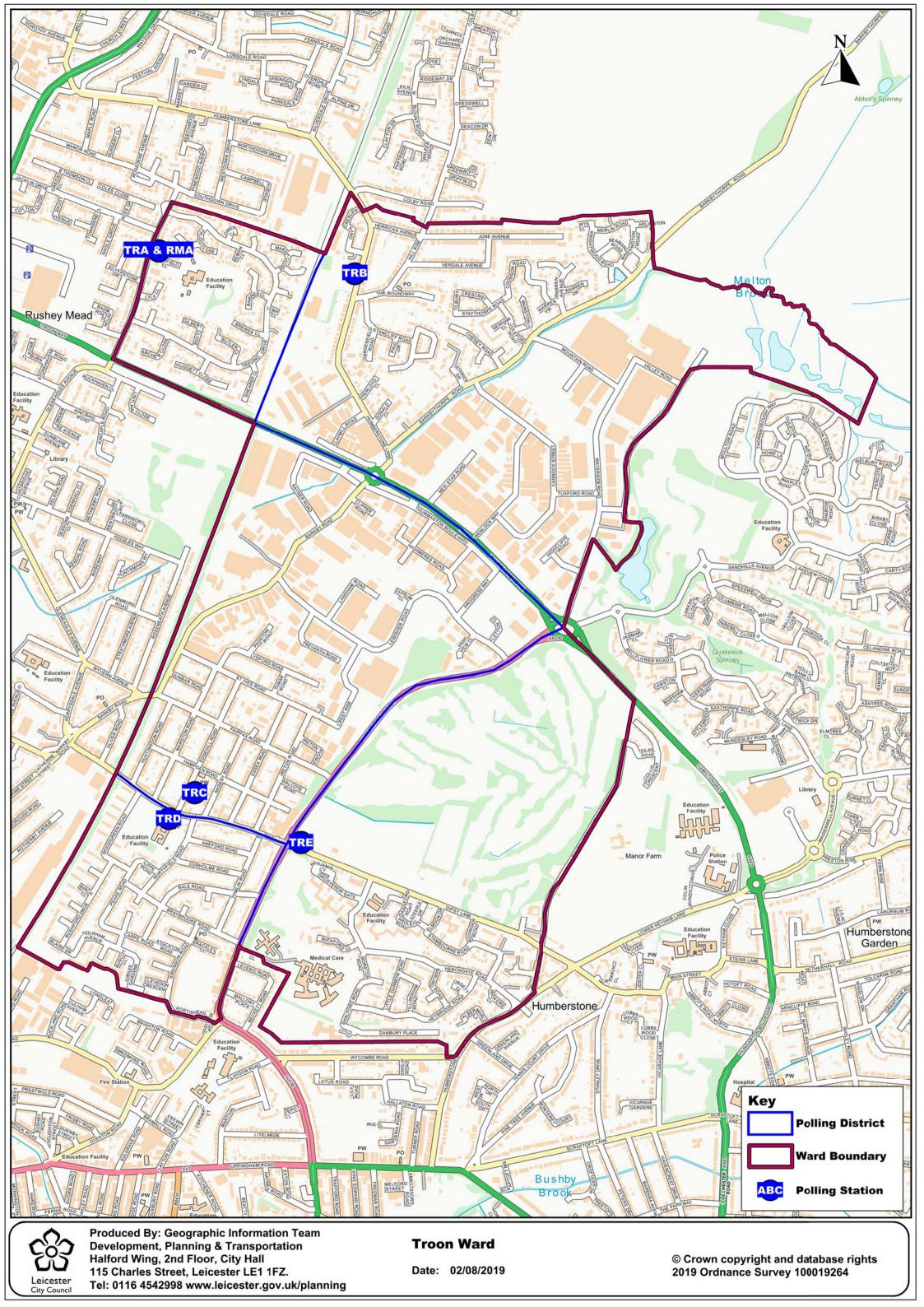
Date: 02/08/2019

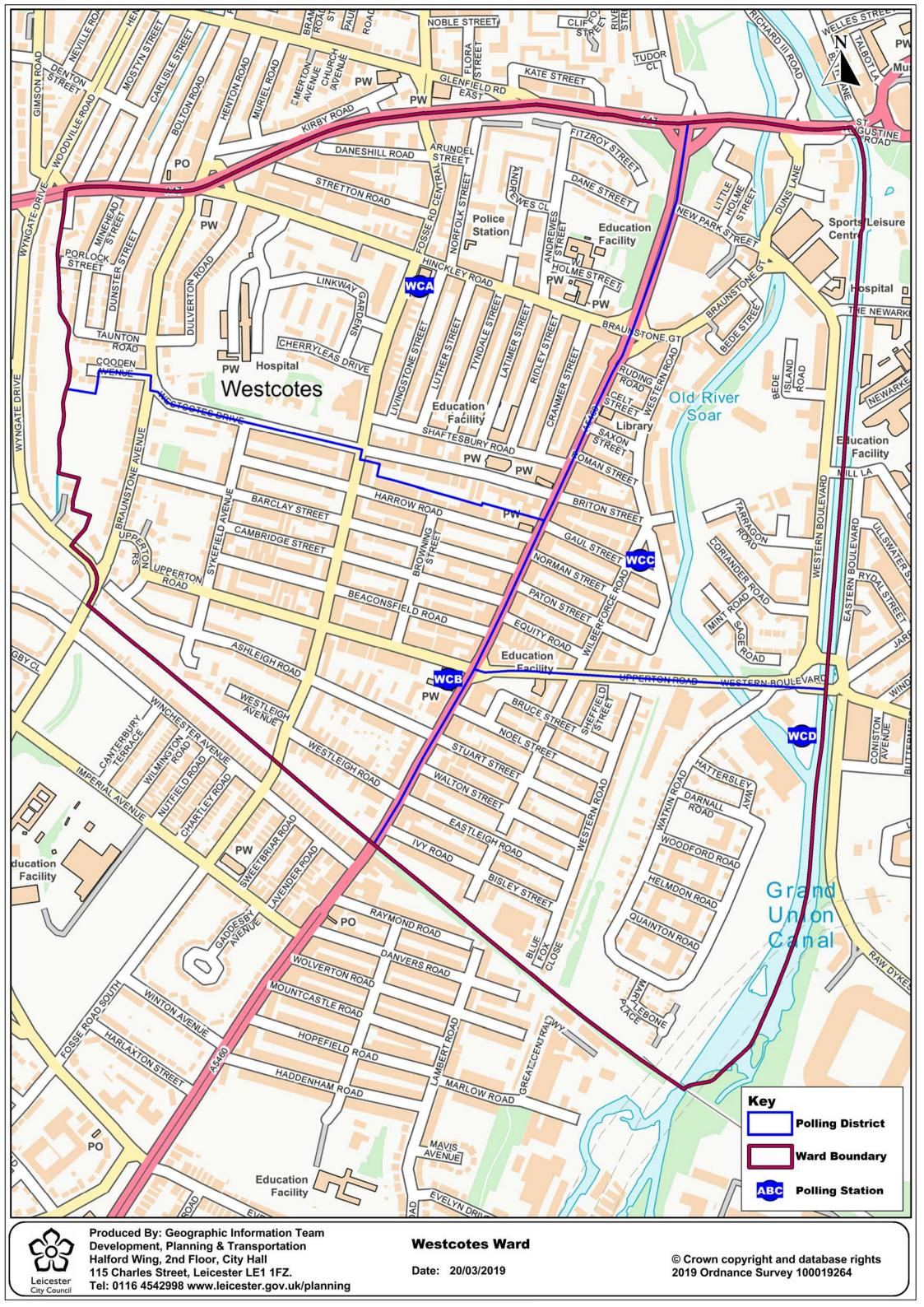


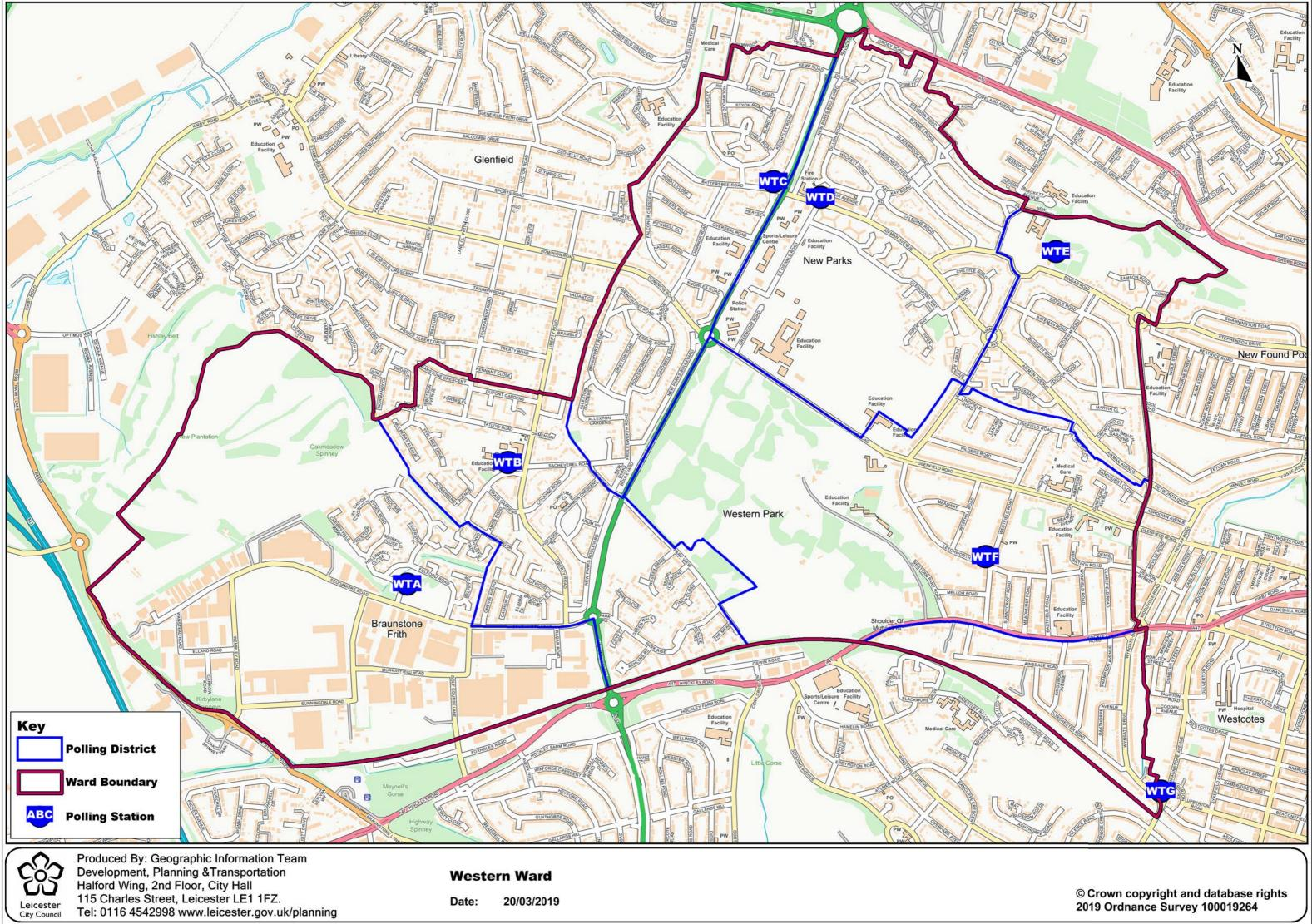


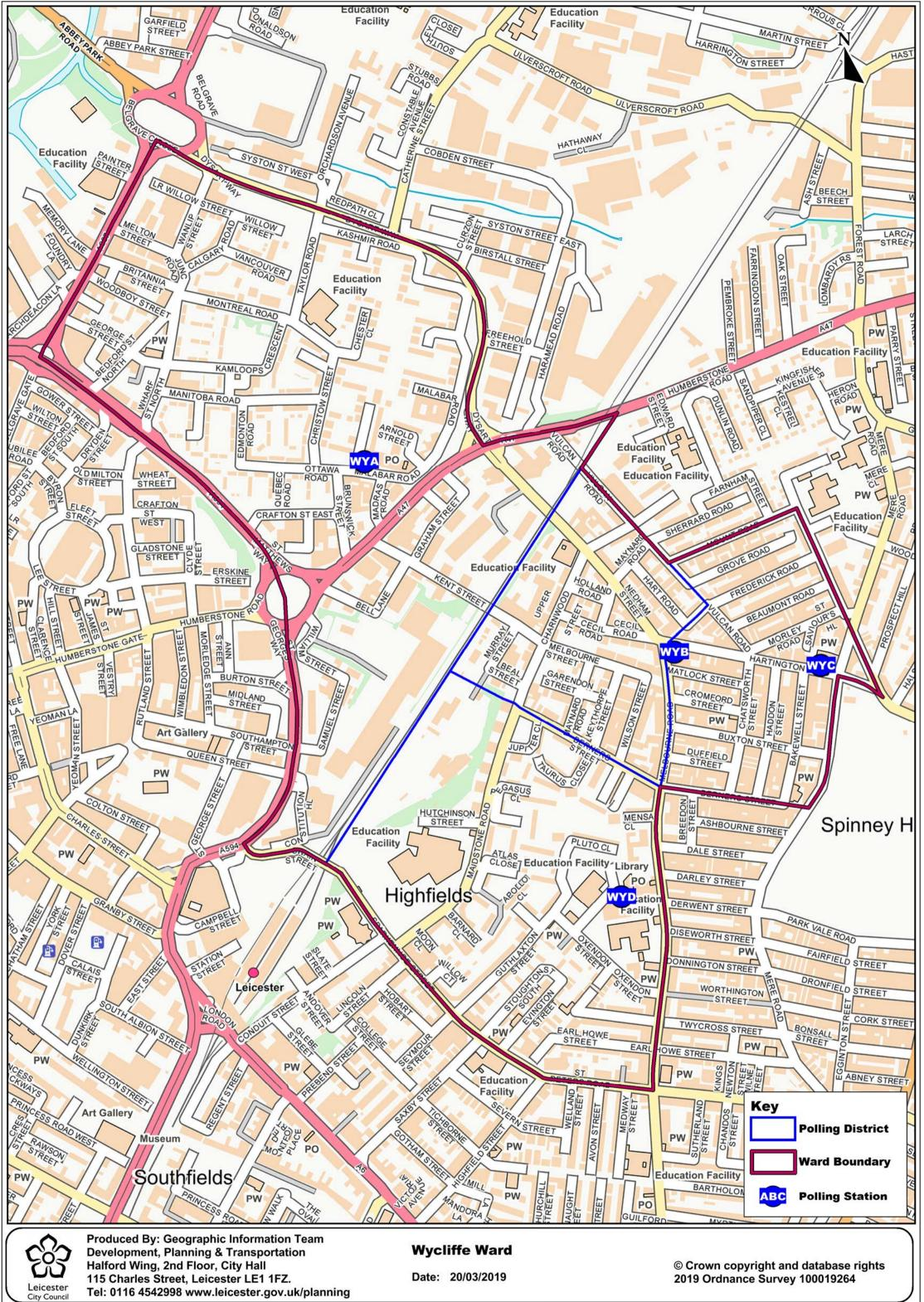












Tel: 0116 4542998 www.leicester.gov.uk/planning